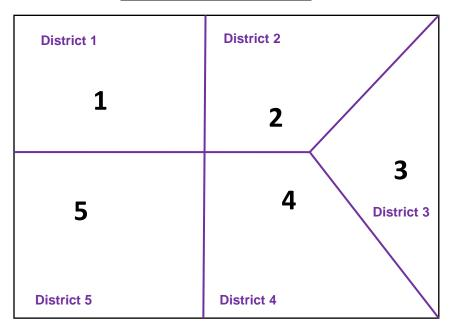
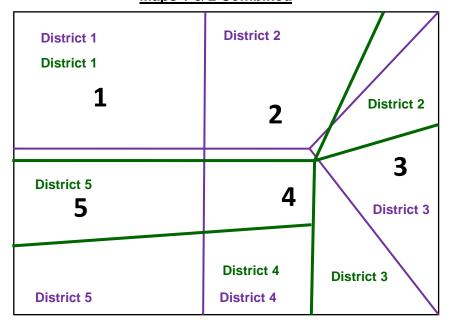
## **Holdover District/Ward Example**

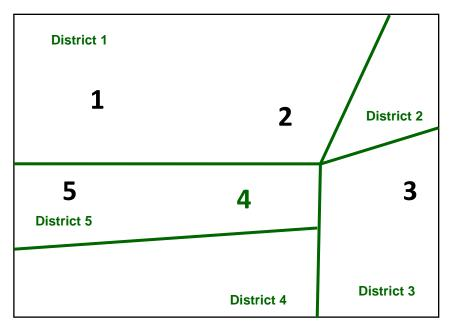
**Map 1: Before Redistricting** 



Maps 1 & 2 Combined



Map 2: After Redistricting



## **Explanation:**

\*Numerals 1-5 indicate residence locations for elected officials in this example.

